

Agenda

- Earth Science Division Overview
- DO Principles and Transition to Pre-Phase A
- Explorers
- Open Science
- Interactions of Applications and Research
- Incubation Program
- What's Next
- Q&A





Questions Process

- During the Q&A, please type your question directly in the Q&A panel
- Or you can email questions to Molly Olonoff at <u>Molly.L.Olonoff@nasa.gov</u>
- Answers to relevant questions will be posted on our website: https://science.nasa.gov/earth-science/decadal-surveys

Earth Science Division Overview

Justice, Equity, Diversity, and Inclusion (JEDI) Group

GOAL: To build a diverse, equitable, inclusive, accessible, and just environment for marginalized communities within the Earth science community by identifying, proposing, and implementing anti-racist actions



Guiding principles:

- Improve IDEA and environmental Justice for Black, Indigenous, and People of Color (BIPOC) communities within the Earth science community
- Actions can be directly undertaken within and specifically benefit ESD's community
- Enabled and championed by ESD Leadership's vision, support, and advocacy
- Create a learning environment around the issues of Justice, Equity, Inclusion, and Diversity
- Modify the criteria, processes, practices, and structures we have in place for soliciting and evaluating proposals to make them more inclusive and equitable, and
- Work together with a diverse outside community to remove barriers for underrepresented groups to participate in and benefit from EO data and application uses

ESD's JEDI Commitment to Inclusion



Prioritize and focus on increasing engagement with minority-serving institutions, HBCUs, and other under-represented groups



Piloted Speak Up! internal educational email series to promote more inclusive language in the workplace



Mandatory training and community dialogues, and workshops to provide necessary trainings on systemic racism and injustices



Continue to collect and analyze current demographic data across programs funding areas



Piloted Dual Anonymous Peer Review across NASA Science through ROSES-2020

2021 Cryospheric Science calls




Advancing Diversity of Review Panels and Reviewing NASA Science R&A Code of Conduct



Increasing Participation in Earth Science Surface Based Measurement Networks RFI

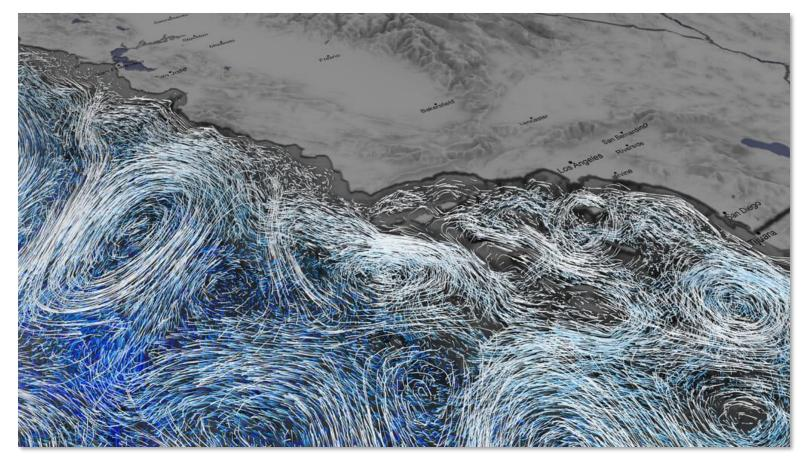
Executive Order on Tackling the Climate Crisis at Home and Abroad

"Together, we must listen to science and meet the moment."



Global atmospheric methane on December 25, 2017. NASA's Scientific Visualization Studio.

White House National Climate Task Force



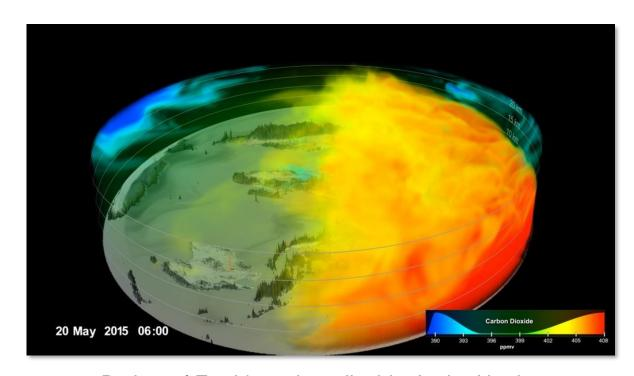
Ocean flows off the west coast of the United States, created in support of NASA's 2020 Sea Level Rise campaign. NASA's Scientific Visualization Studio.

Through its long-term observations of Earth, providing insight into how the planet is changing, efforts to contribute to sustainable aviation and nurturing partnerships with the private sector, **NASA** is poised to help the task force address the most pressing climate change issues today.

Supporting U.S. Actions Related to Rejoining the Paris Climate Agreement

Leadership in the required Global Stocktake

- NASA, JAXA, ESA unique satellite-based GHG observations
- Other satellite assets (operational/research) for ocean/land biomass
- NOAA and international in situ (ground, aircraft) observations
- NOAA/OAR CarbonTracker (modeling) for data assimilation
- NASA-related modeling research
- Collaboration with Copernicus services
- Active engagement with WMO IG3IS activity and related international coordination



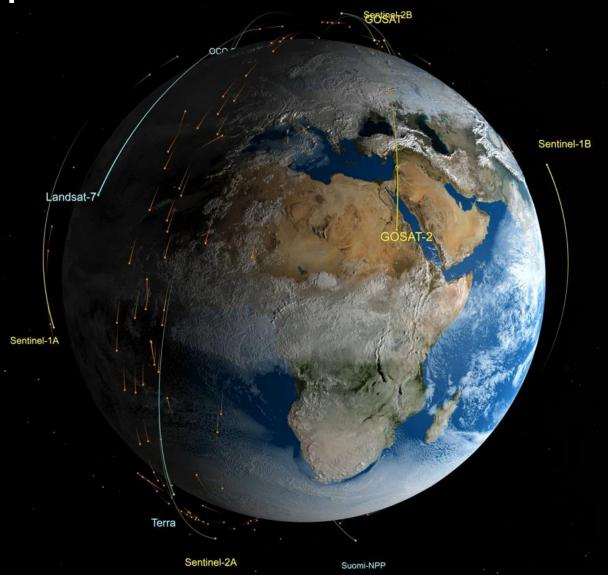
3-D view of Earth's carbon dioxide. In the Northern Hemisphere (right) carbon dioxide accumulates in the winter and spring when plants are dormant.

NASA's Scientific Visualization Studio.

COVID-19 Update

https://earthdata.nasa.gov/covid19/

https://eodashboard.org/



COVID-19 Earth
Observing Fleet

NASA's Scientific Visualization Studio


USA International Commercial

EVM-3 Announcement of Opportunity (AO)

Released November 18, 2020; Proposals were due March 25, 2021



EVM-1 (CYGNSS)



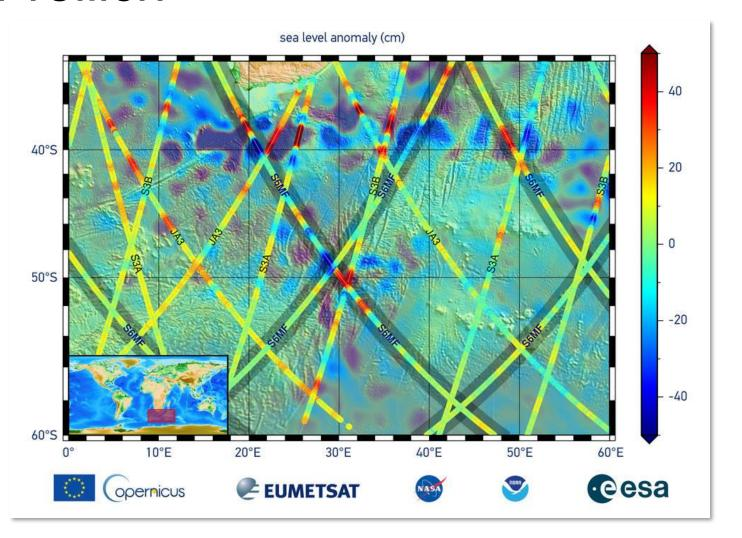
EVM-2 (GeoCarb)

EVM-3
& NOAA
Operational Enhancement
Opportunity

NASA EARTH FLEET **SWOT** (CNES) **OPERATING & FUTURE THROUGH 2023** LANDSAT-9 (USGS) SENTINEL-6 B (ESA, EUMETSAT, NOAA) TROPICS (6) **GEOCARB** NISAR (ISRO) MAIA **TEMPO** TSIS-2 INVEST/CUBESATS PACE (NSO) PREFIRE (2) **SENTINEL-6 Michael Freilich** (ESA, EUMETSAT, NOAA) **GLIMR** CSIM-FD **ICESAT-2** HARP GRACE-FO (2) (GFZ) **TEMPEST-D CIRIS** CYGNSS (8) **CTIM ISS INSTRUMENTS** NISTAR, EPIC (DSCOVR/NOAA) HyTI **CLOUDSAT** (CSA) **EMIT SNoOPI CLARREO-PF** TERRA (METI, CSA) **NACHOS GEDI AQUA** (JAXA, AEB) OCO-3 AURA (NSO, FMI, UKSA) TSIS-1 **CALIPSO (CNES) ECOSTRESS** LIS **GPM** (JAXA) **SAGE III LANDSAT 7 (USGS) LANDSAT 8** (USGS) JPSS-2, 3 & 4 INSTRUMENTS (PRE) FORMULATION OCO-2 **OMPS-Limb** IMPLEMENTATON **SMAP LIBERA** PRIMARY OPS **SUOMI NPP** (NOAA) **EXTENDED OPS** 03.26.2021

Sentinel-6 Michael Freilich

- Successfully passed Post Launch Assessment Review (PLAR) on February 25, 2021.
- Now, the team is going through the cal/val process and data will be available to the public in summer 2021
- The data in the graphic on the right are the first sea surface height measurements from the Sentinel-6 Michael Freilich satellite, which launched November 21, 2020. They show the ocean off the southern tip of Africa, with red colors indicating higher sea level relative to blue areas, which are lower.



NISAR Key Achievement

- The S-band SAR, one of two kinds of radar on the NISAR mission, arrived at JPL on March 19.
- The next day, technicians and engineers moved the S-SAR into the airlock to the Spacecraft Assembly Facility's High Bay 1 clean room.
- The equipment was unpacked over several days in the clean room.



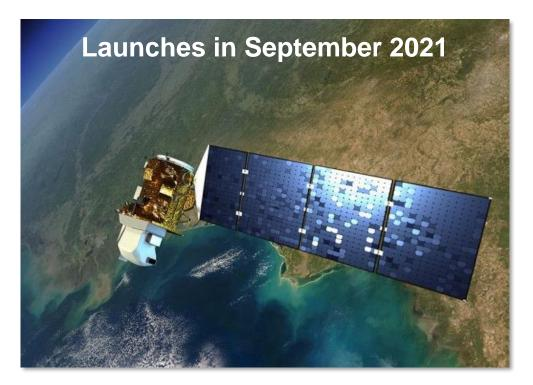


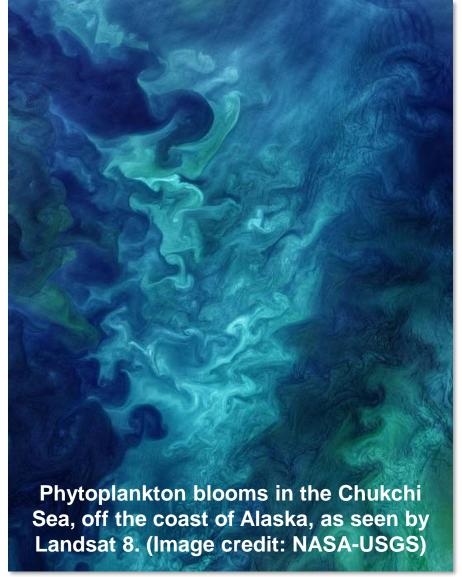




Next Launch: Landsat 9


- Designed and operated to repeatedly observe the global land surface at a moderate scale that shows both natural and human-induced change
- USGS Partnership






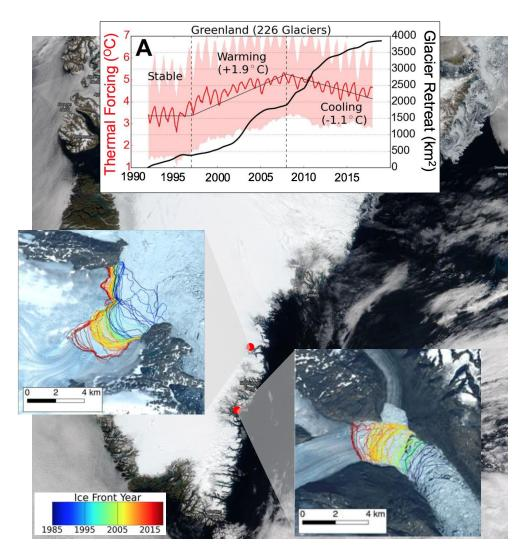
2020 Holidays Mark End for Two CubeSat Missions

- Thanksgiving 2020 CubeRRT (CubeSat Radio Frequency Interference Radiometer Technology)
- Christmas 2020 RainCube (Radar in a CubeSat)





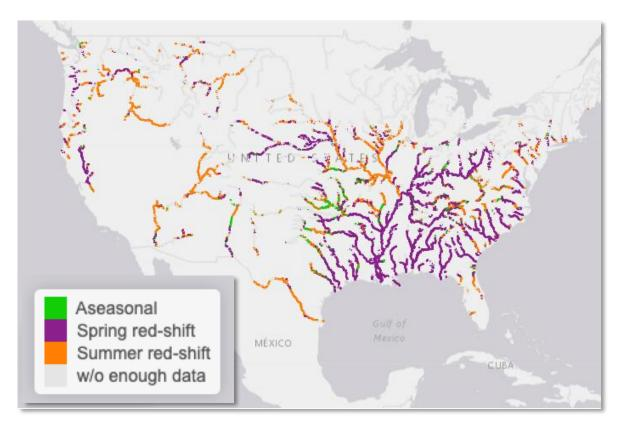
OMG: Ocean Warming Drives Greenland Glacier Retreat



- Multi-year measurements from Oceans Melting Greenland (OMG)
- Role of ocean warming in ice sheet dynamics below the surface
 - Warming indicated by average ocean temperature below 200m
- Ice sheet loss linked from "undercutting"
 - Warm, salty water at bottom of fjords melts the base of a glacier, causing ice above to break apart
 - Changes loss estimates by at least a factor of 2
 - Most significant in deep fjords
- "Memory" in the system
 - Ocean warming paused in 2008–2017, but the net ice discharge from Greenland glaciers kept increasing, ice fronts kept retreating, and rate of undercutting remained higher than in the previous decade

Wood, M., et al. (2021). Ocean forcing drives glacier retreat in Greenland. *Science Advances*, 7(1), https://doi.org/10.1126/sciadv.aba7282

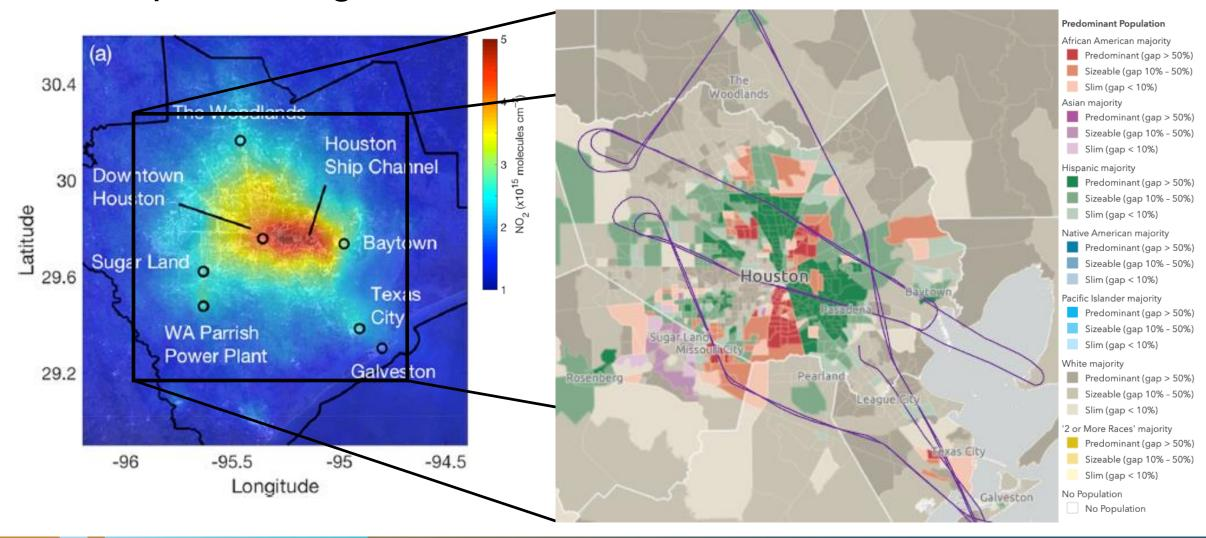
Color of U.S. Rivers is Changing



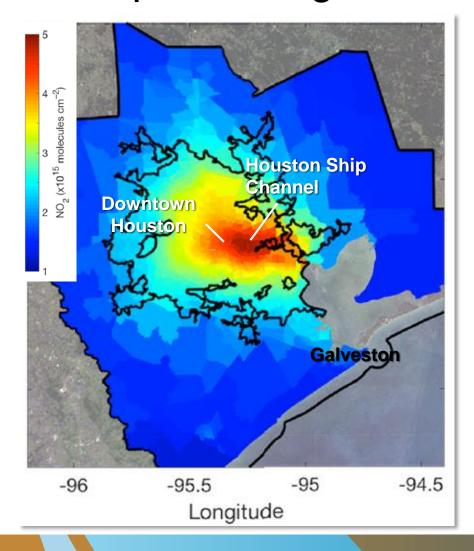
Gardner, J. R., Yang, X., Topp*, S. N., Ross, M. R. V., Altenau, E. H., & Pavelsky, T. M. (2021). The color of rivers. *GRL*, *48*(1), https://doi.org/10.1029/2020GL088946

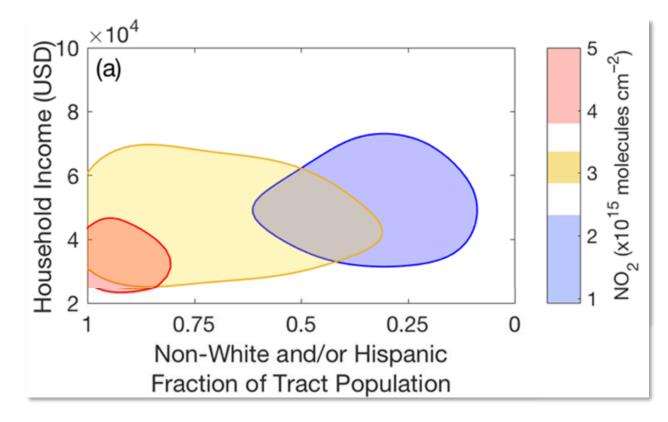
- First map of U.S. river color from river surface reflectance between 1984-2018 from Landsat imagery
- Colors such as blues, greens, browns, and yellows, linked to water quality
 - Related to the amount of sediment, algae, and dissolved organic carbon in water
 - Three seasonal patterns identified
- River color can indicate rivers and drain basin landareas are undergoing rapid environmental change
 - River flow
 - Land use
 - Watershed management
- One third of U.S. rivers had significant color shifts over the last 35 years
 - Hotspots often located near dams and urban areas

Pollution Disproportionately Impacts Low-Income, Non-White, and Hispanic Neighborhoods in Houston, TX



Pollution Disproportionately Impacts Low-Income, Non-White, and Hispanic Neighborhoods in Houston, TX



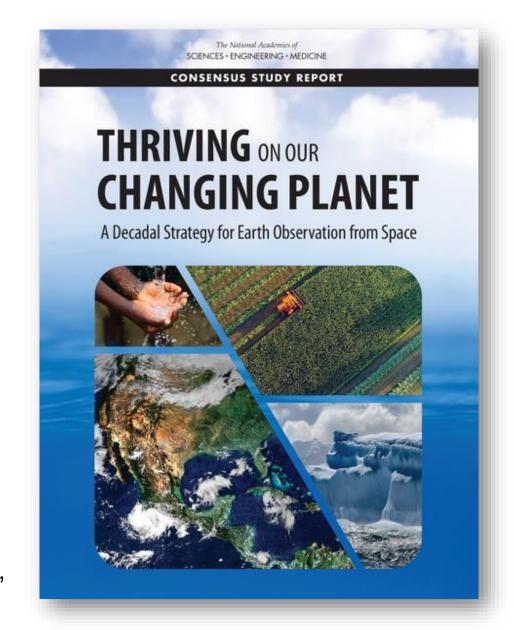


Demetillo**, M. A. G., Navarro, A., Knowles, K. K., Fields, K. P., Geddes, J. A., et al (2020). Observing nitrogen dioxide air pollution inequality using high-spatial-resolution remote sensing measurements in Houston, Texas. *Environmental Science & Technology, 54*(16), 9882–9895. https://doi.org/10.1021/acs.est.0c01864 **FINESST proposal

DO Principles and Transition to Pre-Phase A

2017 Decadal Survey

- Emphasizes partnerships and innovation
- Identifies key questions and observations for:
 - Climate variability and change
 - Weather and air quality
 - Hydrological cycles and water resources
 - Ecosystems and natural resource management
 - Solid Earth dynamics and hazards
- Five Designated Observables:
 - Aerosols (A)*
 - Clouds, Convection & Precipitation (CCP)*
 - Mass Change (MC)*
 - Surface Biology & Geology (SBG)
 - Surface Deformation & Change (SDC)*
- Competed Earth System Explorers, an Incubation element, and Earth Venture Continuity



NASA Principles to Initiate Decadal Observables Programs

- Accomplish Decadal objectives, within constraints
- Be intentional about NASA strategic leadership
- Pursue strategic international partnerships
- Incorporate speed and innovation across the entire value chain
- Leverage U.S. space industry and commercial capabilities
- Establish reserves, within cost targets, consistent with risk posture and prior experience



Ice of various shapes and thicknesses hugs the Labrador Peninsula's coast. NASA Earth Observatory.

Initial ESD Strategy

- Close out five 2007 Decadal Survey studies
 - ACE, ASCENDS, CLARREO, GEO-CAPE, HyspIRI
- Prioritize SBG, A and/or CCP as the first DO missions
- Missions to be directed to NASA Centers
- Instruments obtained through partner contributions or competed AO
- Spacecraft obtained through partner contributions or RFP to industry
- Rapid solicitation for multi-Center study proposals



April 2018 briefing to NASA Centers

Earth System Observatory

CCP

SURFACE BIOLOGY AND GEOLOGY

Earth Surface & Ecosystems

SURFACE DEFORMATION AND CHANGE

Earth Surface Dynamics

CLOUDS, CONVECTION AND PRECIPITATION

Water and Energy in the Atmosphere

AEROSOLS

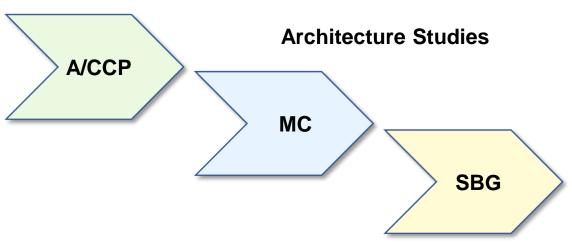
Particles in the Atmosphere

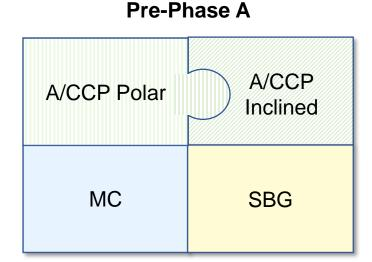
MASS CHANGE

Large-scale Mass Redistribution



Transitioning from Architecture Studies to Pre-Phase A

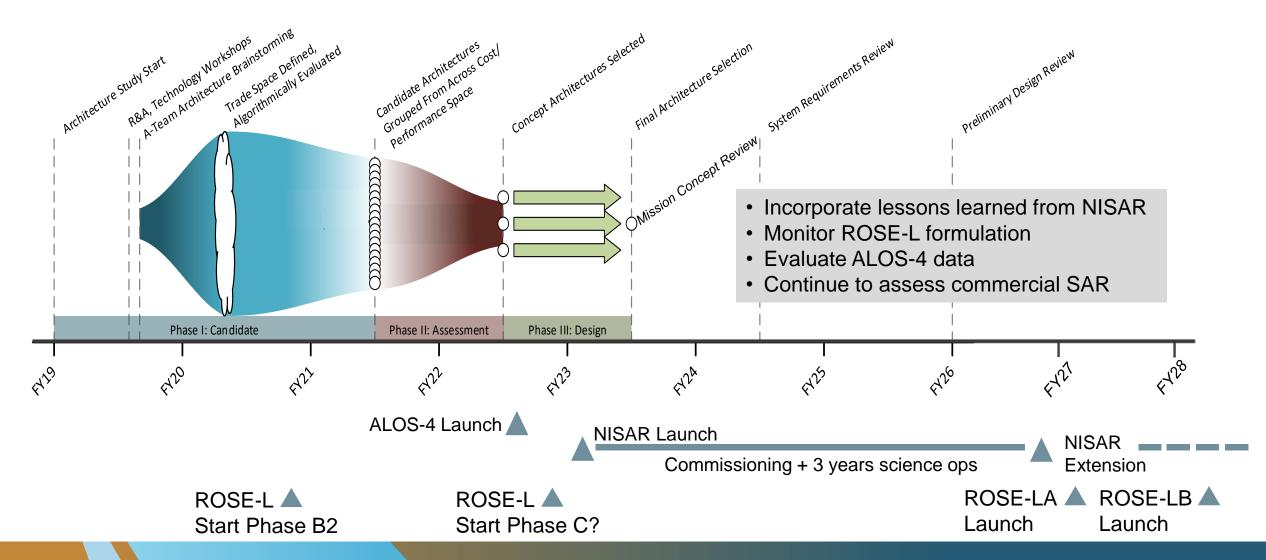




Why Now?

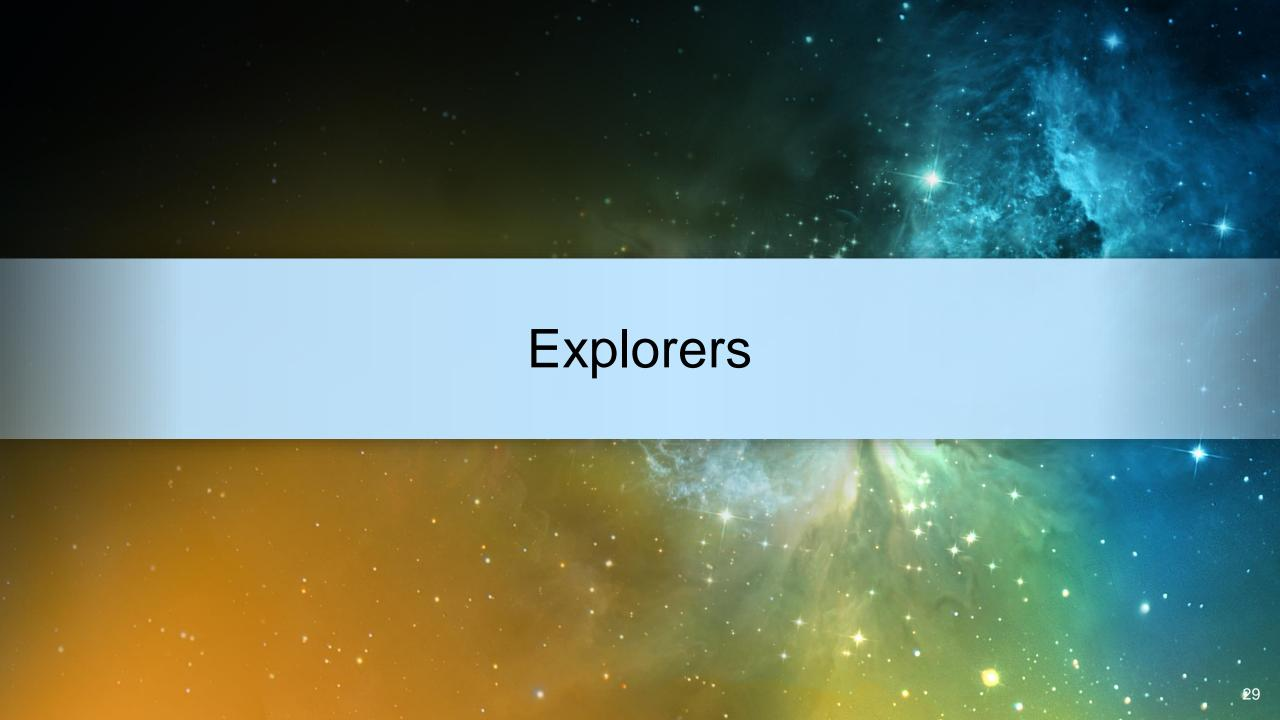
- This interconnected observatory represents a unique opportunity to observe the Earth as a system
- Maximizes science return with the overlap of as many elements as possible
- Builds on the momentum developed during the first two years
- Improves the likelihood of establishing its first elements before 2028

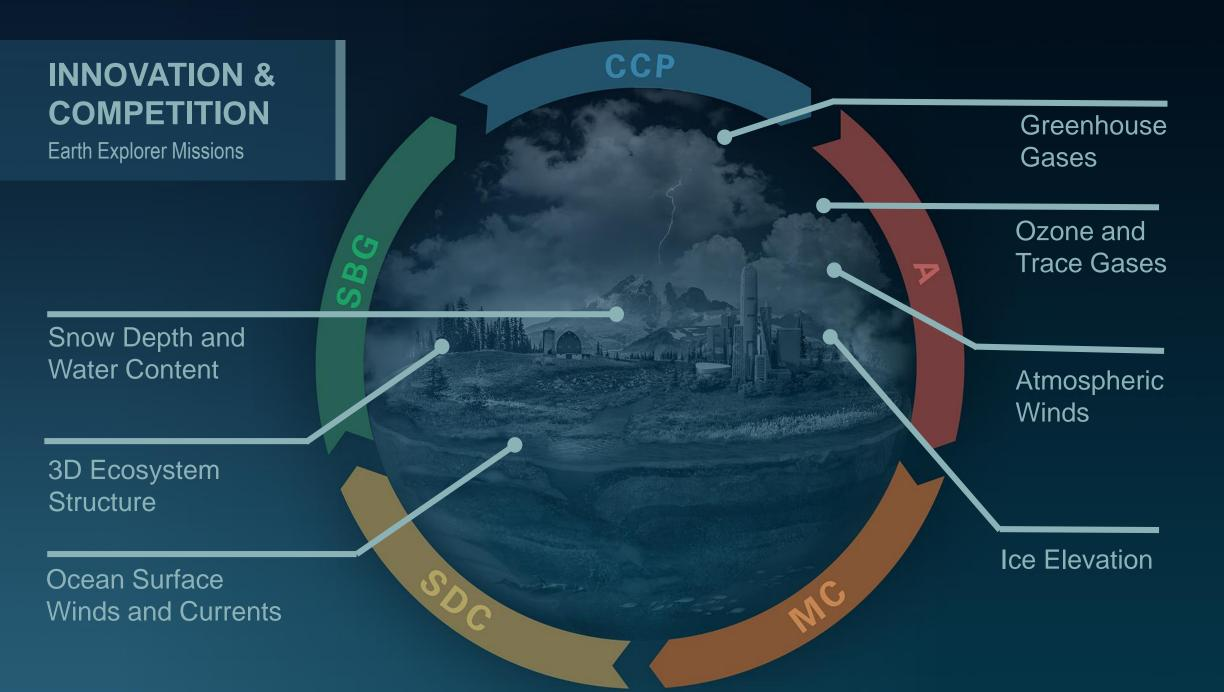
Why Not SDC Now?



Pre-Phase A & Beyond

- Project Authorization Letters establish projects at JPL and GSFC, and direct the scope of work for Pre-Phase A
 - Define architecture path forward
 - Identify trade studies around that architecture
 - Define international partnerships
 - Open-source science
 - Applied Sciences
- Projects will "graduate" to Phase A with the successful completion of a Mission Concept Review and KDP-A, dependent upon:
 - Concept maturity
 - Continuity considerations
 - Available budget
 - Alignment with partnership opportunities



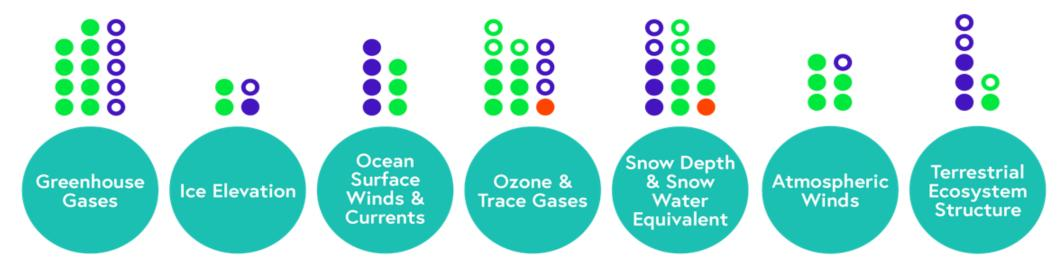


Status & Strategy

- The Decadal Survey recommended a new competed Earth System Explorer (ESE) flight element
- Suggested implementing 3 of 7 Targeted Observables as Explorers
- ESE will use a two-step AO process, similar to Explorer solicitations in other SMD divisions
 - \$350M cost-capped (including launch services) observing systems/missions
 - 9–14-month Phase A prior to down-select
 - First solicitation will likely allow proposals for any observable from the DS Explorers list
 - Subsequent ESE solicitations will likely restrict primary observable foci based on previous selections
 - ESD will encourage solicitations that address more than one ESE Observable and that support other aspects of the DS-recommended ESD portfolio
- New ESE Program Office to be established
- Implementation will be paced by availability of funds

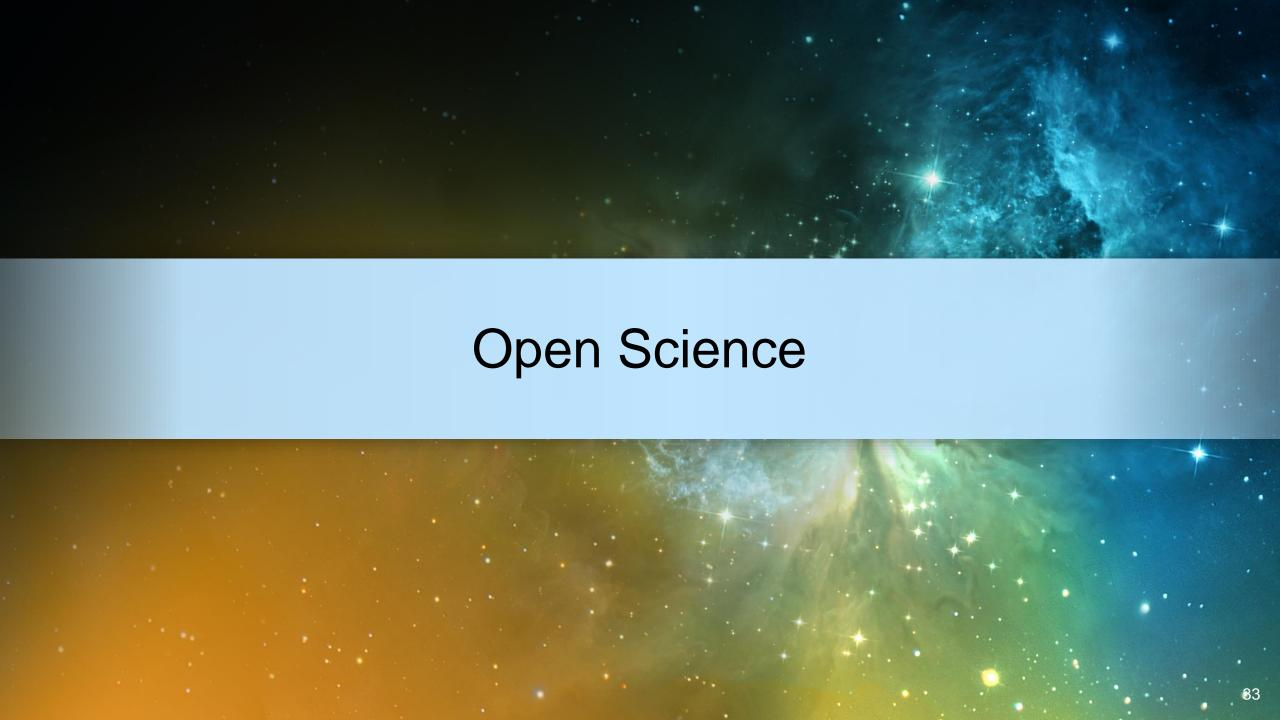
Explorers Technology Investments Position NASA for Success





- Information Systems
- Observation Technology
- Technology Validation

- Solid circle indicates project solicited prior to 2017 Decadal Survey
- Ring shape indicates project solicited after release of 2017 Decadal Survey



Chief Science Data Officer

- On March 5, ESD announced that Kevin Murphy, Program Executive for Earth Science Data Systems, was selected as its new and first Chief Science Data Officer
- Official start date was March 15
- The Chief Science Data Officer is responsible for leadership of SMD's data strategy and policy and the implementation of ESD's Data Program

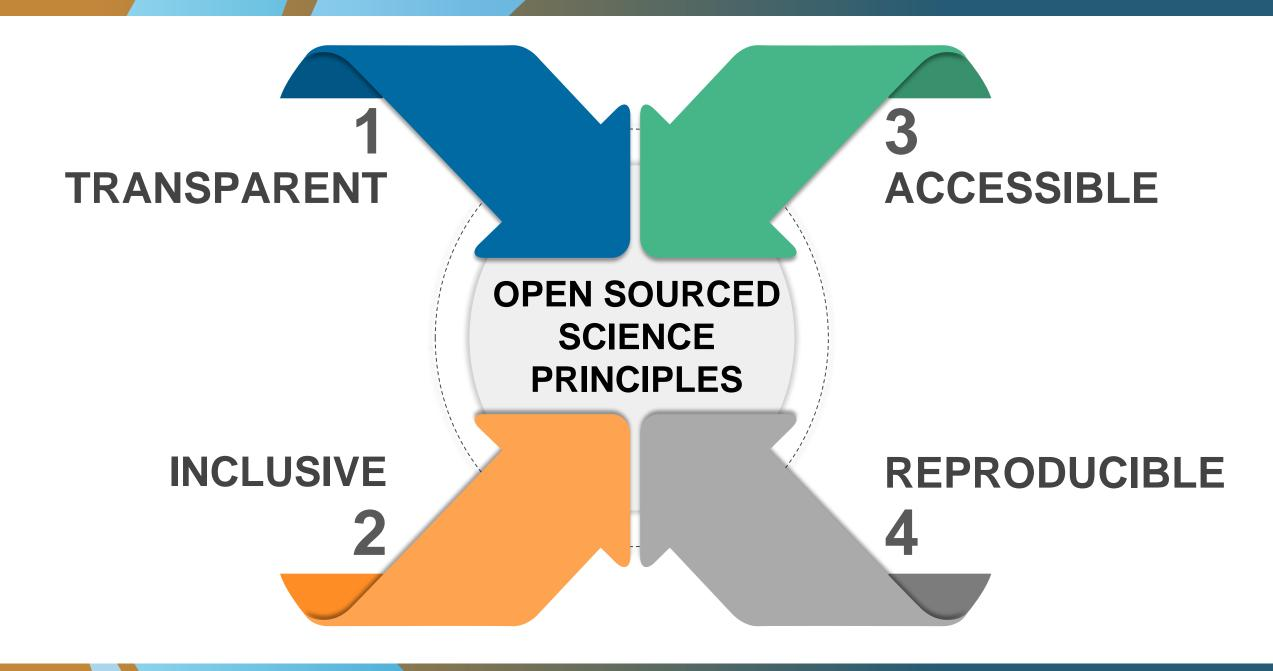




A Vision for Open Sourced Science

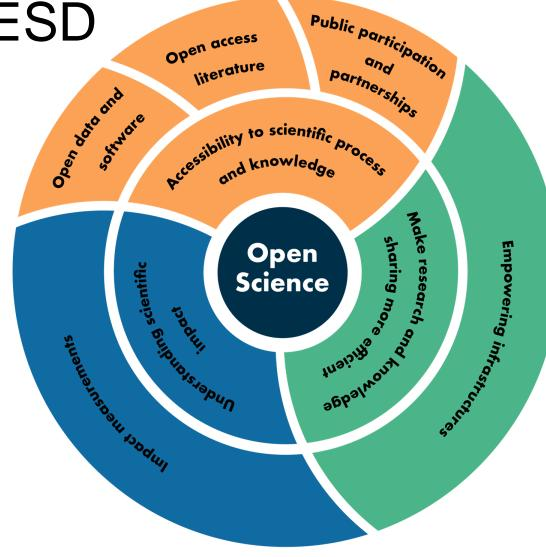
Expand participation, improve reproducibility, and accelerate scientific discovery for societal benefit.



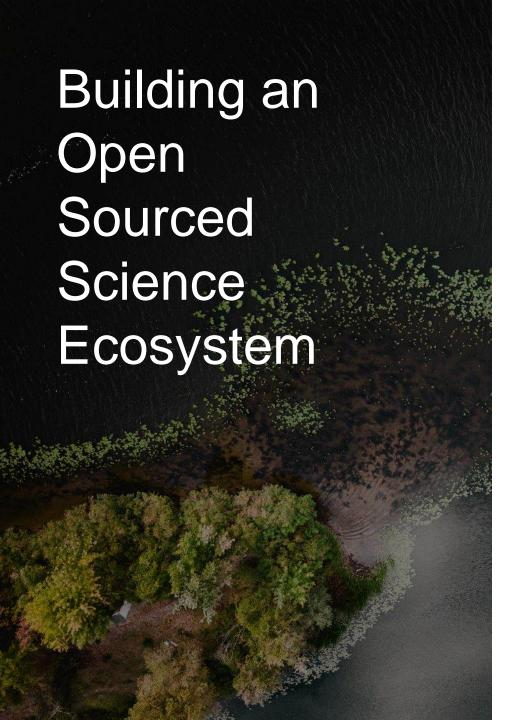


Open Science Goals for ESD

Open science is a collaborative culture enabled by technology that empowers the open sharing of data, information, and knowledge within the scientific community and the wider public to accelerate scientific research and understanding.



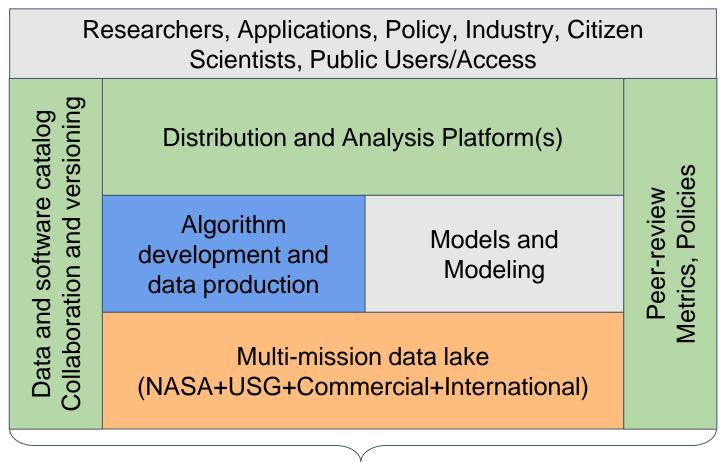
Clear alignment with the SMD Strategy for Data Management and Computing



- Initiate new missions, research, and applied activities as open science projects
- Implement clear policies for software, publications, and data
- Integrate and improve existing capabilities to support data management, access, computing, analytics, and collaboration
- Build the community through training, workshops, competitions, and incentives

Open Sourced Science Components

An integrated earth observatory is at its heart a data system with capabilities to support sharing, stewardship, equitable access, and collaboration in support of research and applications activities.



Community Development Approach

Pre Phase-A Cross DO Study: Data Processing

Developing concepts for an open common science data processing system for product generation (L1 - 4).



Study facilitated and funded by Data Systems Program

Approach

 Initiate an architecture concepts and prototyping study co-led by JPL and GSFC with support from DO teams.

Expected DO Commitment

.5 WYE and 3 workshops over 12 month period

Deliverable

 Architectural options for an open common science data processing system for L1 - 4 products that identifies risks, incentives and potential partnerships.

Ground Rules for Cross DO Study

- Missions will be responsible for costs of generating science products.
- Missions will adhere to open data, software, algorithm, and publication policies (i.e. SMD Information Policy currently in draft form).
- Missions will develop algorithms, software, and documentation in open systems from the start (Level 1 - 4).
- Earth Science Data System (ESDS) Program will be responsible for stewardship (software, documentation, and data), archival, distribution, user support, and publicly available analysis capabilities.
- Efforts should focus on identifying and reusing suitable existing capabilities.





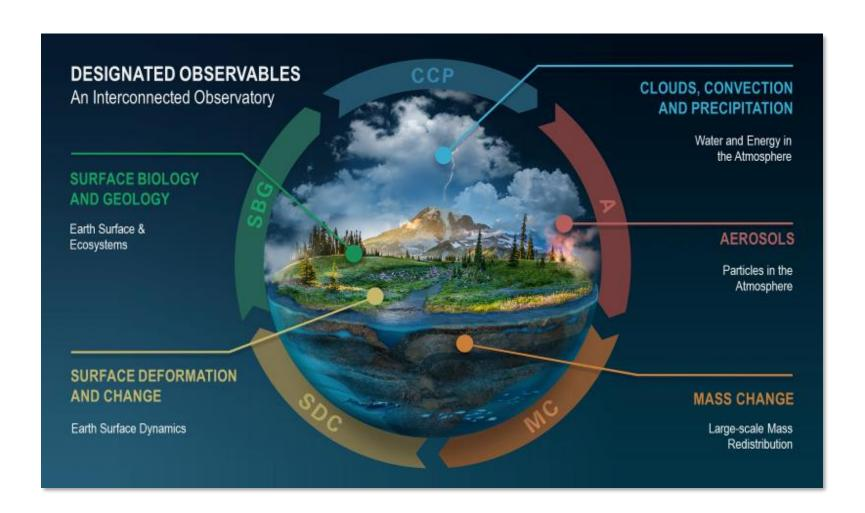
In Summary

We have a strong vision for the future and have been making strides towards open science.

For DOs entering Pre-Phase A, we have an opportunity to build-in open science principles at project initiation to tackle common challenges and in turn, build a community dedicated to transparency, inclusivity, accessibility, and reproducibility.



Interactions of Applications and Research




Research and Applied have fundamentally worked differently on SBG than ever before.

I think it's true for all DOs.

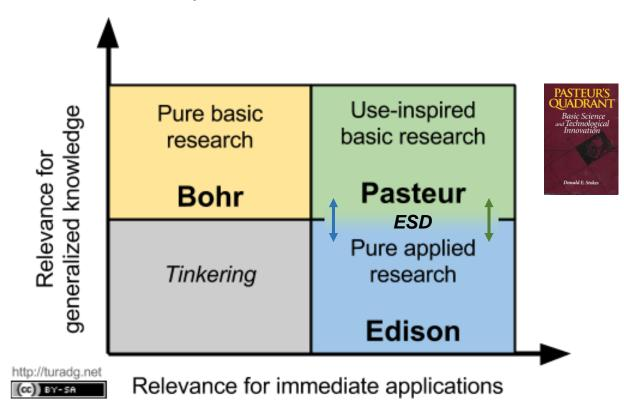
Woody Turner

Community Challenge

"Pursue increasingly ambitious objectives and innovative solutions that enhance and accelerate the science/applications value of space-based Earth observation and analysis to the nation and to the world..."



"To its credit, NASA has increasingly integrated applications into flight programs and research, with results that have been embraced by both the science and applications communities." p.61



Note: This figure did not appear in the Earth Decadal Survey

DOs, Research, Applications

Applications ⇐⇒ Research

Maximize the return on NASA's investments by enhancing scientific knowledge, applications value, and overall societal benefits of the Designated Observables to broad audiences

User Communities

Uses of data and information products to improve decisions for societal and economic benefits. Feedback from non-traditional audiences. Expand ROI beyond research and new knowledge of Earth

Earth Science Knowledge

Research results and some co-production. Broader sector awareness and familiarity with research pursuits of DOs & researchers.
Build anticipation of research results and identify new research pursuits

Stakeholders

Broaden the range of communities and organizations that are aware of and interested in the NASA mission plans

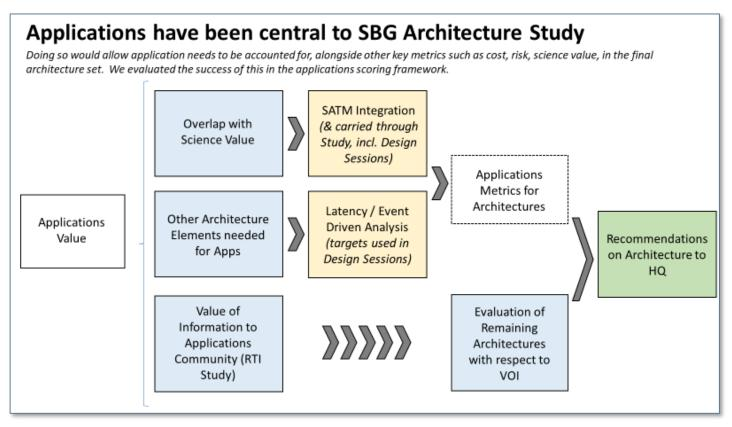
Interactions of Applications and Research

What Does This Look Like DO Studies



Approach

- Joint (research/applications) teams
- Clear mapping of applications integrations
- Science and Application Traceability Matrices (SATMs)
- Community engagement
- Integrated architecture evaluation



Example of clear mapping of applications integrations with SBG.

Interactions of Applications and Research

What Will This Look Like

Pre-Phase A and Beyond



What will this look like ...

Mission Products, Science Teams, and More

Mission Products

 Deliberate approach to mixture of low-level and high-level data products to serve range of researchers and users; algorithm development
 Open science possibilities

PLRA and Level 1 Requirements

Integration of applications

Pre-launch data

 Significant, deliberate efforts for proxy data, simulated data, airborne data

Early Adopters

 Implement revamped program, including clear expectations on Science Team members to engage with EAs

Science Teams:

Composed of people spanning expertise in research, applied research, and applications

- Pre-Launch Teams: People who can work data product developments to address needs across research and user communities; Applications Working Group as standard element
- Post-Launch Teams: Need to move from a varied, ad hoc approach to design deliberate efforts enabling a mixture of perspectives. Applications Working Group as standard element (opt-out)

Community Assessment Reports

- In Pre-Phase A, Earth science projects produce a Community Assessment Report (CAR) to document information about relevant applications communities
- The CAR characterizes the communities, including technical and organizational aspects. The projects use the information as part of mission concept decisions.
 - RTI International contractor supporting each project team in creating the CAR in Pre-Phase A
- The CAR serves as a reference document for the project team, PE, PS, PAL, and others throughout the lifecycle. Info may be relevant to any phase of the lifecycle – not just Pre-Phase A.



The ESD Directive on Project
Applications Program stipulates a
CAR in Pre-Phase A

Building on Established Capabilities

SBG

- SISTER Project
- Western bioDiversity Time Series data acquisition
- ECOSTRESS:
 Science and Applications
 Team
- Early Adopters
- Joint meetings of Biodiversity program (R&A) and Ecological Forecasting program (Applied Sciences)

A/CCP

- Health & Air Quality Applied Sciences Team: Researchers meeting with Managers, Officials, Users
- TEMPO Early Adopters
- MAIA Early Adopters
- GPM Applications
- FIREX-AQ Community

MC

- High Mountain Asia: Projects and community of researchers and applications specialists; joint leadership by R&A and AppSci
- GEWEX Program
- USGS Groundwater Census
- GRACE-FO Science Team: Includes 2 people with applications experience
- Relationship with California Dept of Water Resources
- Space Geodesy

What will this look like ...

Continuing & New Cross-Benefits



A/CCP

Continuing topical workshops

- Continue audience engagement and CAR development
- Further collaborations between Health and AQ Applications, Tropospheric Composition,
 Radiation Sciences, and Weather research
- Follow-up with communities already engaged
 - Air Quality Workshop March 2021: End users engaged with study team members
 - Transportation Logistics Workshop Nov 2020: Insights on transport and logistical activities for aviation, maritime, roads and highway systems with Study Team

SBG

Further development of methods for joint basic and applied research

 Example: Both increase our understanding of the geophysics of volcanoes while simultaneously gauging the extent of the hazard they pose to surrounding communities

Foundations & Philanthropies

"...a successful process for exploiting external trends might include at a minimum, a survey of ...non-traditional partnerships such as philanthropists and nonprofits"

2017 Decadal Survey

Exploring Opportunities to:

- Accelerate the rate of scientific discovery
- Pursue bigger and more complex science questions
- Drive development of technology, data and science applications
- Stimulate and open up new lines of scientific application
- Force-multiply the impact of the Earth Observation sector by synergizing public and private investments

Currently exploring opportunities with

BILL & MELINDA GATES foundation











Incubation Program

Study Team Report Update

PBL and STV reports to be available at NASA HQ Decadal Survey Website by week's end (4/16)!





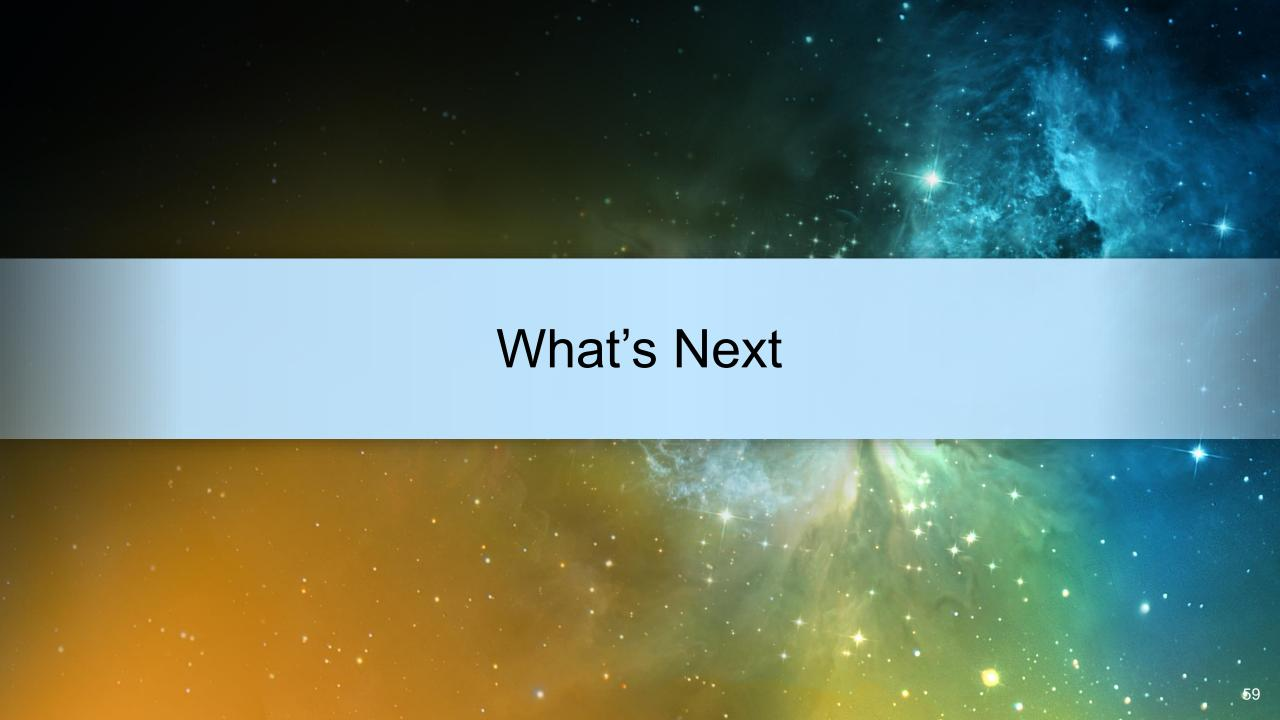
https://science.nasa.gov/earth-science/decadal-pbl

https://science.nasa.gov/earth-science/decadal-stv

ROSES-21 DSI Solicitation

- DSI-21 to be released in late Spring 2021 as an amendment to ROSES (element A.45)
- NASA will utilize Study Team Reports to inform DSI-21 development
- ESTO and Science groups working jointly to develop DSI-21 contents
 - Since drafting has begun, few details can be discussed at this time
 - Anticipate allowing for awards in *Science* and *Technology*
 - Technology awards will be similar in size to an Advanced Component Technology (ACT) task; science awards similar in size to R&A awards.
- Selections anticipated early CY 2022; new awards expected to begin ~Feb-Mar 2022
- ESTO will manage technology awards; R&A will oversee science awards. All tasks will report in the ESTO Benerities System (EBS) Instrument Incubator Program IIP-21, ROSES (element A.41) release

Instrument Incubator Program IIP-21, ROSES (element A.41) release is imminent. It will allow for proposals that can support PBL or STV.



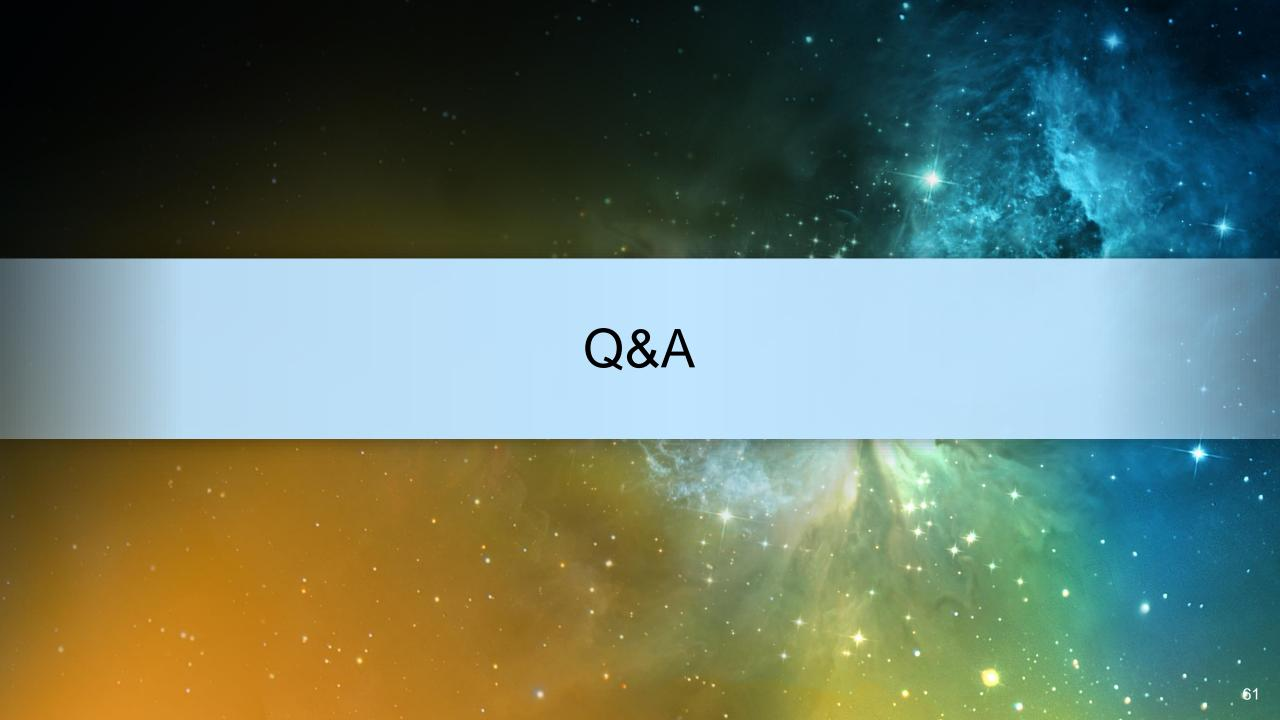
What's Next?

ESD Decadal Survey Web Page:

https://science.nasa.gov/earth-science/decadal-surveys

- ESD Leadership Team continues to address additional DS topics
- Check the ESD Decadal Survey web page to:
 - Find meeting schedules and details
 - Ask questions and see answers as they become available
 - Review information in previous sets of charts
- Next Community Forums
 - July 15, 2021; 1-3 p.m. EST
 - November 18, 2021; 1-3 p.m. EST
 - WebEx and telecon information, in addition to other updates, will be posted on the NASA ESD Decadal Survey website
 - For information about future Decadal Survey Community Forums, please send an email to Amy Treat at <u>Amy.A.Treat@nasa.gov</u>





Questions Process

- Please type your question directly in the Q&A panel
- Or you can email questions to Molly Olonoff at <u>Molly.L.Olonoff@nasa.gov</u>
- Answers to relevant questions will be posted on our website: https://science.nasa.gov/earth-science/decadal-surveys



A Continuum of Open Sourced Science

- Data access (\$\$)
- Accessible publications (\$\$)
- Siloed systems
- Limited Communication
- Proprietary Software
- · "Closed-tent" culture

- Free unlimited data access
- Fully documented open software and algorithms
- Fully linked data and publications
- Open Access Journal Publications
- Fully Transparent Processes
- Reproducible across platforms
- "Teaching" Culture

Fully Closed Fully Open

- No public data access
- No publications
- No insight into processes
- No reproducibility
- · "Black Box" Culture

- Free data access
- Open software and algorithms
- "Green" Journal Publication
- Documented Processes
- Reproducible in specific environments
- "Open-Tent" Culture

Investments in Open Sourced Science

Cross DO Study: Data Processing

Developing concepts for a common science data processing system for product generation.



Cross Agency Partnering: NOAA

NASA/NOAA joint cloud-based data lake pilot motivated by needs of both agencies



Improve Existing Capabilities

Multi-Mission
Algorithm and Analysis
Platform (MAAP) will
be expanded to
include support for
hybrid compute
environments,
especially for HEC.



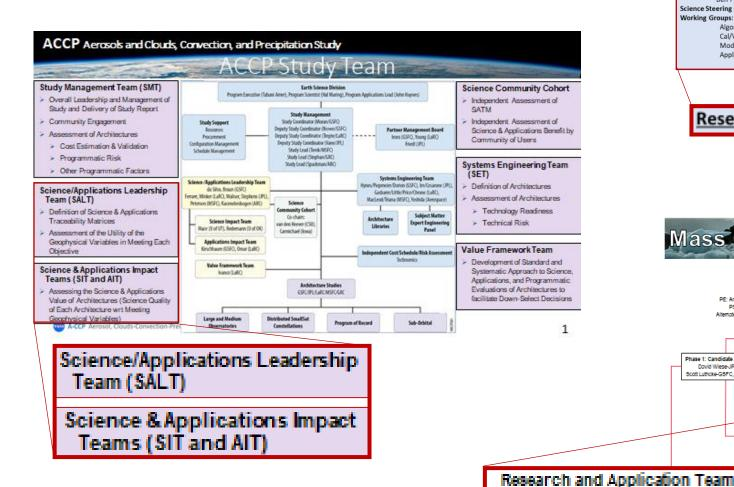
Cross DO Study: Data Latency

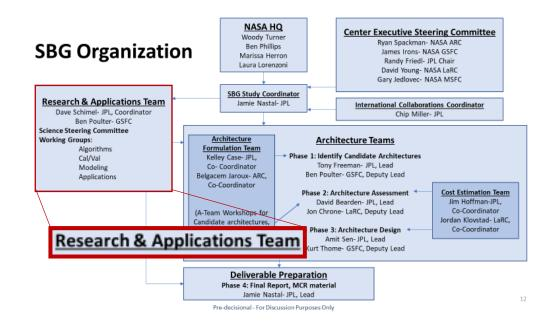
Evaluating flight hardware and ground system architectures to minimize product latency across DOs.

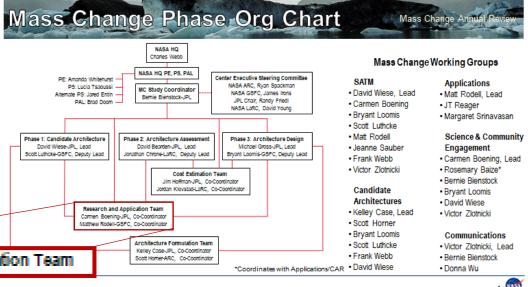


What does this look like ...

Joint Teams





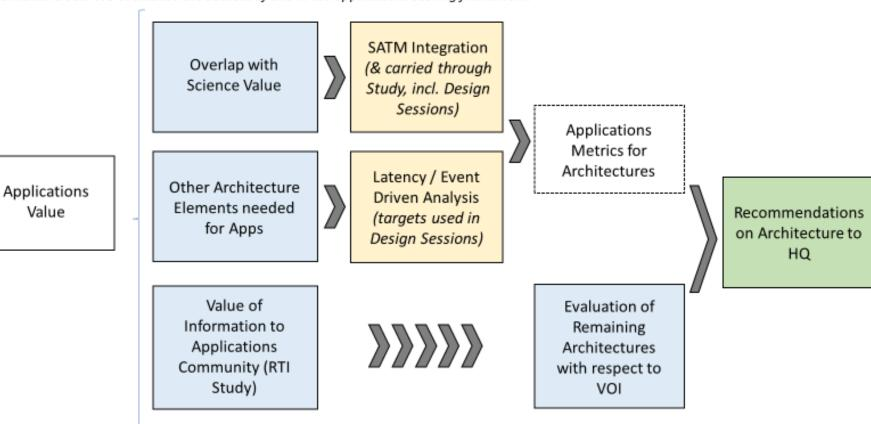




Clear Mapping of Applications Integration

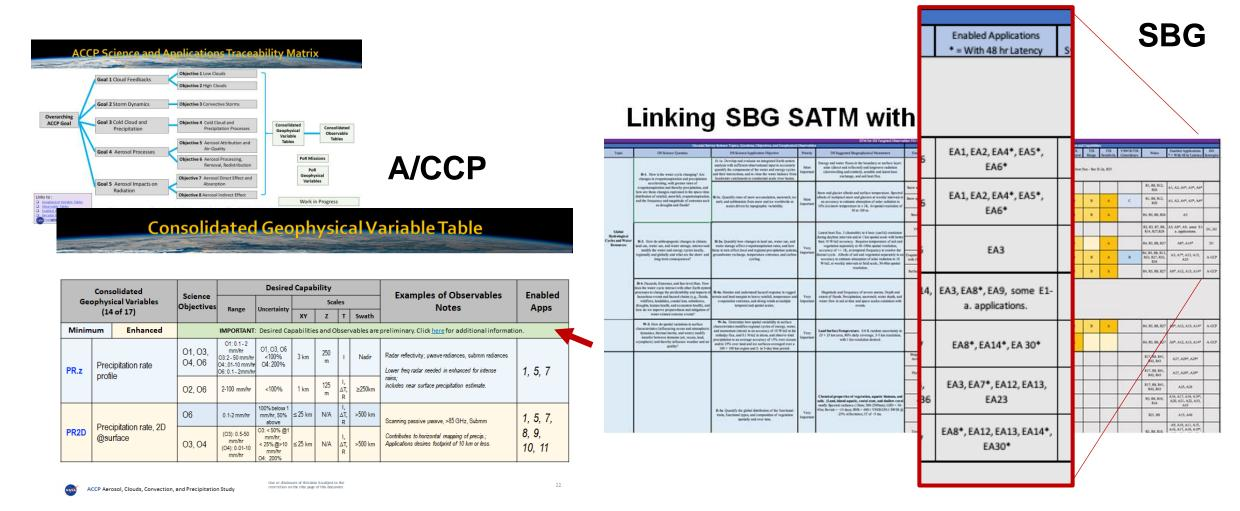
Applications have been central to SBG Architecture Study

Doing so would allow application needs to be accounted for, alongside other key metrics such as cost, risk, science value, in the final architecture set. We evaluated the success of this in the applications scoring framework.



What does this look like ...

Science and Applications Traceability Matrices



Sept 2019 SATM Public Release Candidate E

What does this look like ...

Community Engagement

ESD Community Forums

Address cross-benefit of research and applications

A/CCP



SBG

- Community workshops & webinars
- Topical seminars
- Individual interviews
 - 562 respondents in broad survey;
 40 in-depth interviews
- Social media (website, blog)
- Remote sensing training
- Town Halls, conference participation
- Pathfinder activities

All DOs: Audience Engagement Support

Contracted with RTI International to support all of the DO Study Teams:




- Characterize user communities, especially industries and private companies
- Expand beyond traditional audiences
- Support development of Community Assessment Reports (Pre-Phase A req)
- Compile information to inform architectures and mission concept

Integrated Architecture Evaluation

MC

Research Areas and Applications integrated in Science Value assessment of Architectures



SBG

Science Value, Applications Value, and Community Assessment integrated in Architecture Evaluation

